



Poster 1 (Blue)



Kenai Brown Bear with a fresh salmon catch.

https://www.adfg.alaska.gov/index.cfm?adfg=livingwithbears.kbbchome





Poster 2 (Red)




Plate #5. Grand Coulee Dam, an impassable hydroelectric dam on the Columbia River, Washington. (Photo by: Larry Dominguez)





Poster 3 (Green)




Plate #3. Clearcut logging along Matheny Creek, Washington. (Photo by: Jeff Cederholm).

Clearcut Logging is when most or all trees in an area are uniformly cut down.





Poster 4 (Orange)




Plate #4. Urbanization and habitat loss in the Puyallup River estuary and floodplain, Tacoma, Washington. (Photo by: Washington Department of Natural Resources Photo and Mapping section).

Urbanization often brings pollution that may enter the waterways and soil nearby.





Poster 5 (Purple)



Plate #17. Commercial salmon fishing vessel. (Photo by: Washington State Historical Society, Tacoma, WA. Curtis. Photo Negative No. 63811).